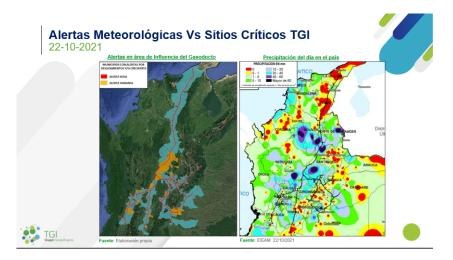
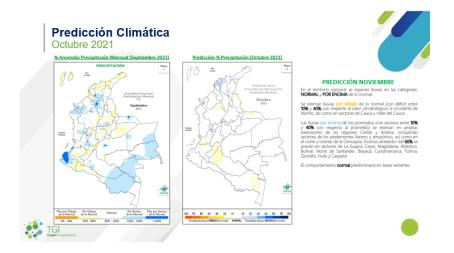


- Based on specialized public meteorological information, this information is crossed against the infrastructure of the operation.
- Monitoring and verification points are generated based on the result of this comparison.
- With technical visits in the field, the materialization or not of an alert and its possible emergency situation and management are determined.
- This analysis is part of the company's preparation for the consequences of climate change and how to manage this associated risk.










• The Center for monitoring the status of natural resources of projects, works or activities subject to licenses, permits and / or environmental procedures under the jurisdiction of the national environmental licensing authority ANLA, generates reports based on predictions of precipitation against the infrastructure licensed.

• Based on these reports plus the generation of internal early warnings, follow-ups and the possibility of specific monitoring of the infrastructure are generated.



ANE	~	REPORTE DE CONDICIONES HIDROMETEOROLOGICAS 221902021 7:30:33 SIPTA CENTRO DE MONITOREO DEL ESTADO DE LOS RECURSOS NATURALES DE LOS PROYECTOS A LUCENCIAS, PEROFECTIVADADES SUJETOS A LUCENCIAS, PENDENSOS NOT TAUS DE COMPETENCIA DE LA AUTORIZAD NACIONAL DE LUCENCIAS AMBIENTALES - ANILA COMPONENTE HOROLÓGICO					Pégina 2 de 2	
2801		62	16/10/18	0.4	21/10/21	2.9	10.7	
1507		17.1	18/10/18	0.1	20/10/20	5.3	3.1	
1508		82	16/10/16	0.1	21/10/21	3.1	27	
2805		19.1	17/10/17	0.8	19/10/19	6.2	43.0	
2314		15.6	17/10/17	1.4	16/10/16	9.3	0.5	
ALERTA		ONES: Vación del Plan o		particular los	protocolos y proced	imientos de resp	uesta establioci	
Roja	TOMAR ACCIO Evoluar la acti para el escena Mantener las 1 acciones coort	ONES: vación del Plan o rio amenazante. Ineas de comuni dinadas.			protocolos y proced a el SNGRD que este			
	TOMAR ACCIC Evaluar la acti para el escena Mantener las a acciones coor PREPARARSE Evaluar la acti Revisar las áre Activar los sis	oviéle: vación del Plan d rio ameniziante. lineas de comuni dinadas. : vación el Plan de as de posible af lemas de monito	cación y cadenas d e Contingencia, en fectación en caso d preo y alertas tempr	e llamadas cor particular con l e materializació ranas.		en su territorio y a respuesta. grantes.	establecer	





- A team traveling to the rights of way identifies possible consequences associated with climate change that may affect infrastructure and operations.
- Based on this identification and the intensity of the events, immediate, short and medium-term actions are determined to mitigate, control and suppress these threats.



